

DEPOSIT OF STATEMENT and PLAN
SECTION 31(6) OF THE HIGHWAYS ACT 1980

To Surrey County Council:


1. I am and have been since 1988 the owner within the meaning of the above section of the land known as Vanners Copse and Kennel Field at West End Farm, Frensham, more particularly delineated on the plan accompanying this statement and thereon coloured or hatched pink

1. The aforementioned land lies partly in the Parish of Frensham and partly within the boundaries of Rowledge, Farnham

2. In accordance with the provisions of Section 31 of the Highways Act 1980, I declare that there are no public rights of way of any sort over the said land nor do I recognise any such public right of way whatsoever and I have not dedicated nor shall dedicate any way over the said land as a public right of way.

3. The deposit shall comprise this statement and accompanying plan.

Signed



Name

PHILIPPA MARGARET HALL

Address

THE OAST HOUSE
WEST END LANE.....
FRENHAM.....
SURREY GU10 3EP.....

Date

24th  2011.....

Signed [witness]



Name [of witness]


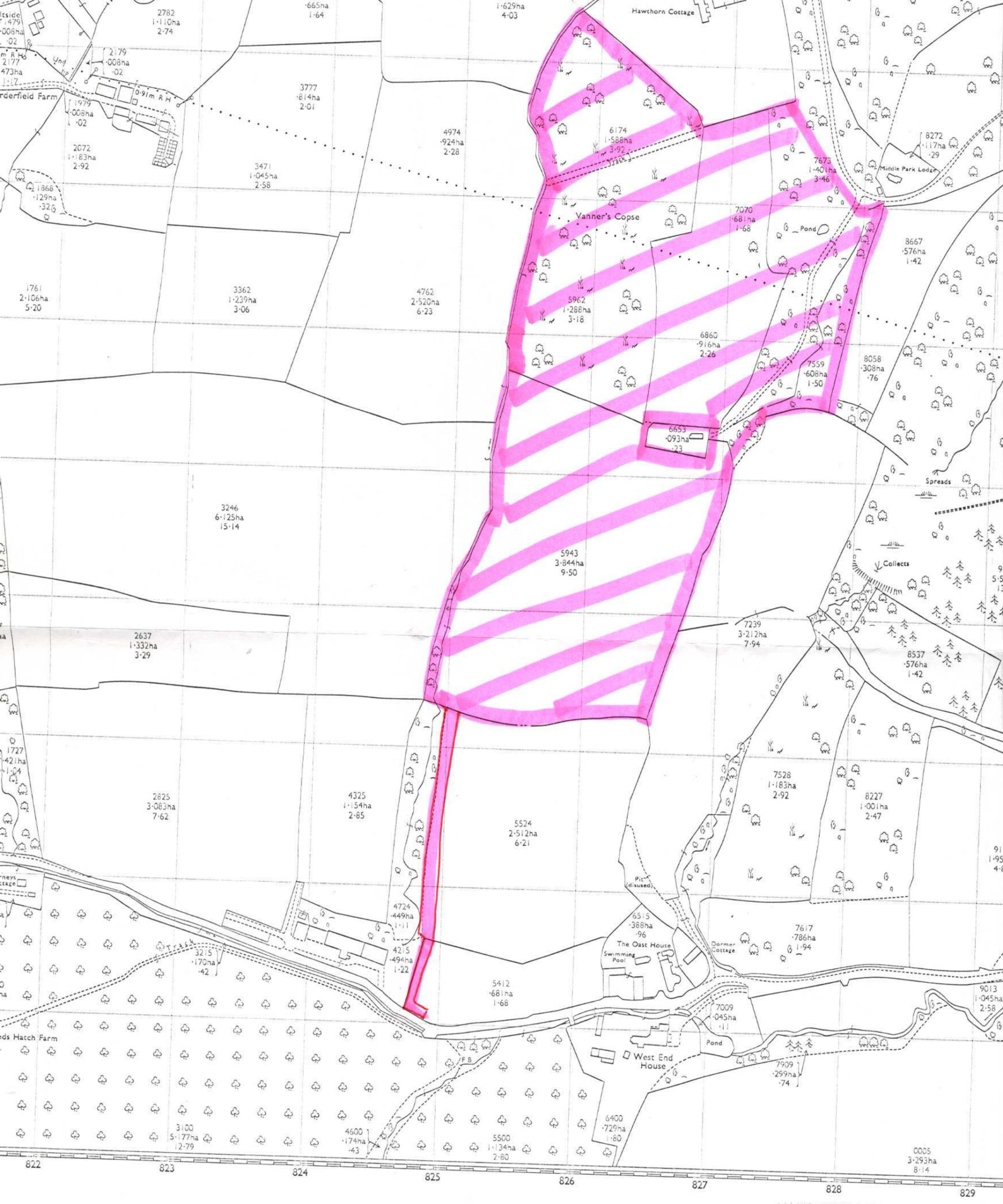
NICHOLAS HALL

Address

45 ABBEY ST
FARNHAM
GU9 7RT

Occupation

IT/TEL ANALYST



Levelled.....1952.53
 Boundaries.....Aug 1973

*BEFORE, RUPERT HILL
 SOLICITOR, 20 AUSTIN
 ST LONDON*

- B.H.....Beer House
- B.M.....Bench Mark
- B.P.....Boundary Post
- B.S.....Boundary Stone
- C.....Crane
- C.H.....Club House
- Chy.....Chimney
- Cn.....Capstan
- D.Fn.....Drinking Fountain

- ABBREVIATIONS
- L.B.Sta.....Lifeboat Station
 - L.C.....Level Crossing
 - L.G.....Loading Gauge
 - L.Ho.....Lighthouse
 - L.Twr.....Lighting Tower
 - m.....Metres
 - M.H.W.....Mean High Water
 - M.H.W.S.....Mean High Water Springs

- P.T.P.....Police Telephone Pillar
- R.H.....Road House
- rp.....Revision Point
- S.....Stone
- S.B.....Signal Box
- S.Br.....Signal Bridge
- S.D.....Sundial

-Non-coniferous trees
-Coniferous trees